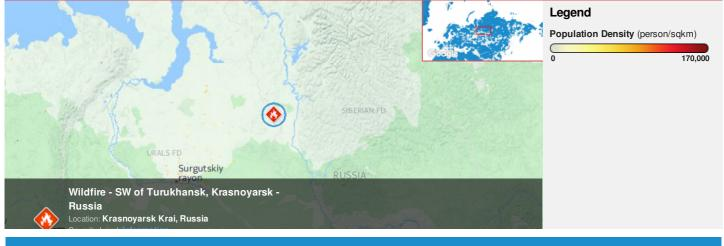
Ś	Pacific Disaster Center	HONOLULU	WASH.D.C.	ZULU	NAIROBI	BANGKOK	TOMSK
	Area Brief: General Executive Summary	<b>17:56:12</b> 26 Jul 2016	<b>23:56:12</b> 26 Jul 2016	<b>03:56:12</b> 27 Jul 2016	<b>06:56:12</b> 27 Jul 2016	<b>10:56:12</b> 27 Jul 2016	<b>10:56:12</b> 27 Jul 2016

Region Selected » Lower Left Latitude/Longitude: 61.956787137999996 N°, 82.050878092 E° Upper Right Latitude/Longitude: 67.956787138 N°, 88.050878092 E°



### **Situational Awareness**

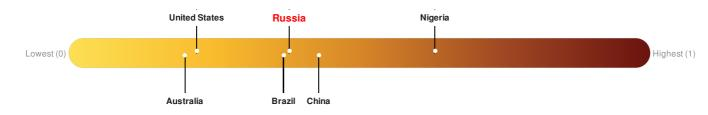
Additional information and analysis is available for Disaster Management Professionals. If you are a Disaster Management Professional and would like to apply for access, please register here. Validation of registration information may take 24-48 hours.

## **Current Hazards:**

Active Wild Fire								
Event	Severity	Date (UTC)	Name	Lat/Long				
	0	27-Jul-2016 03:51:00	Wildfire - SW of Turukhansk, Krasnoyarsk - Russia	64.96° N / 85.05° E				
Source: <u>PDC</u>								

# Lack of Resilience Index:

Lack of Resilience represents the combination of susceptibility to impact and the relative inability to absorb, respond to, and recover from negative impacts that do occur over the short term. **Russia** ranks **99** out of **165** on the Lack of Resilience index with a score of 0.38.



Russia ranks 99 out of 165 on the Lack of Resilience Index. Based on the sub-component scores related to Vulnerability and Coping Capacity, the three thematic areas with the weakest relative scores are Governance, Marginalization and Environmental Capacity.

Source: <u>PDC</u>

**Regional Overview** 

Additional information and analysis is available for Disaster Management Professionals. If you are a Disaster Management Professional and would like to apply for access, please register here. Validation of registration information may take 24-48 hours.

# **Population Data:**

**Populated Areas:** 

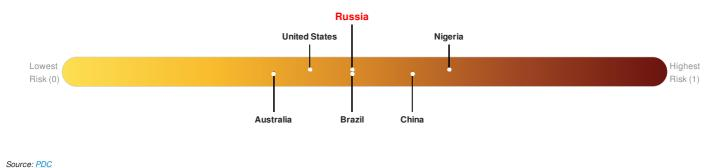
75 000 Igarka - Less than 50,000 Total: 21,035 Max Density: 1, 111 (ppl/km<sup>2</sup>) 50 000 25 000 0 Source: iSciences Igarka

### **Risk & Vulnerability**

Additional information and analysis is available for Disaster Management Professionals. If you are a Disaster Management Professional and would like to apply for access, please register here. Validation of registration information may take 24-48 hours.

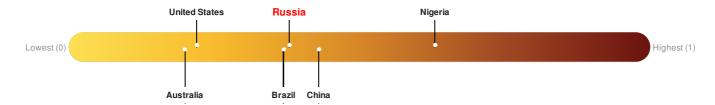
## Multi Hazard Risk Index:

Russia ranks 89 out of 165 on the Multi-Hazard Risk Index with a score of 0.48. Russia is estimated to have relatively high overall exposure, low vulnerability, and medium coping capacity.



## Lack of Resilience Index:

Lack of Resilience represents the combination of susceptibility to impact and the relative inability to absorb, respond to, and recover from negative impacts that do occur over the short term. Russia ranks 99 out of 165 on the Lack of Resilience index with a score of 0.38.



Russia ranks 99 out of 165 on the Lack of Resilience Index. Based on the sub-component scores related to Vulnerability and Coping Capacity, the three thematic areas with the weakest relative scores are Governance, Marginalization and Environmental Capacity.

Source: PDC

Additional information and analysis is available for Disaster Management Professionals. If you are a Disaster Management Professional and would like to apply for access, please register here. Validation of registration information may take 24-48 hours.

No significant land or population areas exist within the current map extent. Please use http://atlas.pdc.org/atlas/ for dynamic mapping capabilities of this hazard.

### **Disclosures**

\* As defined by the source (<u>Dartmouth Flood Observatory</u>, University of Colorado), Flood Magnitude = LOG(Duration x Severity x Affected Area). Severity classes are based on estimated recurrence intervals and other criteria.

The information and data contained in this product are for reference only. Pacific Disaster Center (PDC) does not guarantee the accuracy of this data. Refer to original sources for any legal restrictions. Please refer to PDC Terms of Use for PDC generated information and products. The names, boundaries, colors, denominations and any other information shown on the associated maps do not imply, on the part of PDC, any judgment on the legal status of any territory, or any endorsement or acceptance of such boundaries.